
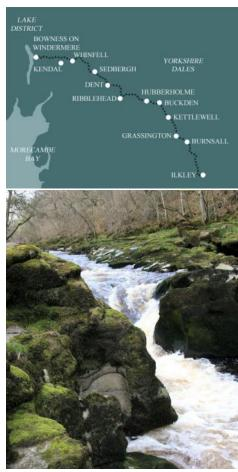


1:017687 72335

e: info@mickledore.co.uk

w: www.mickledore.co.uk





# Dales Way

The Dales Way crosses through the Yorkshire Dales from east to west, spending much of its time on the riverside paths bordering the Rivers Wharfe and Dee. The path begins in Ilkley, a market town at the eastern edge of the Dales and takes a route through Wharfedale and Dentdale, before crossing into the foothills of the Lake District to finish on the shores of Lake Windermere, England's largest lake, in the Lake District.

This is primarily a riverside walk threaded between market towns and ancient limestone village hamlets. In between, the route takes in shorter sections of moors, fell sides and limestone pavement to keep the route interesting.

The Yorkshire Dales is an internationally renowned National Park, with a characteristic landscape of limestone dry stone walls and isolated field barns with small villages and hamlets dotted through the steep sided valleys.









1: 017687 72335

e: info@mickledore.co.uk

w: www.mickledore.co.uk





### **Summary**

### Why do this walk?

- Charming historic limestone villages dotted along the River Wharfe.
- Pleasant, not too strenuous, walking in the distinctive Yorkshire Dales landscape - you've got time to relax, soak up the peaceful ambience, and enjoy the views.
- Skirts the beautiful Howgill Fells, one of the quietest corners of Cumbria.

#### **Essential Info**

Length	4 - 9 nights			
Full Route Length	81 miles / 130 km			
Shortest Break Length	21 miles / 34 km			

#### Grade







Easy to Moderate

The route, which is waymarked over its entire length, is relatively straightforward. The paths usually follow valley systems but rises up to 450 metres at its highest point. A good route for regular walkers.

Terrain: The route generally follows rivers and valley bottoms. Crossing from Wharfedale to Dentdale (after Buckden & Hubberholme) the route rises over the moorland, up to a height of 450m.

What's it like underfoot? On the whole the paths are well defined and maintained, but at times it can be rough underfoot with some muddy paths, so good footwear is essential.

How Much Up & Down? Most days are rolling with gentle ascent and descents. The climb from Buckden to the highpoint on the route is the biggest at about 150m.

Signposting: Generally good, but use your map and guidebook as well.

Navigation: Pretty straightforward. You may encounter hill fog on the highest day, but route is pretty well defined.

Weather: You may be lucky enough to encounter warm, dry weather over the whole route and enjoy dry paths and tremendous views, but you must be prepared because the weather can change quickly. Good clothing and waterproofs essential!

### Route

Lower Wharfedale: Ilkley to Burnsall The route starts at Ilkley, an old market

town marking the eastern edge of the Dales and heads upstream along the banks of the River Wharfe. Enroute you pass Addingham and Bolton Abbey, an impressive 12th century ruin set in the parkland of the Duke of Devonshire's estate. The path enters Strid Wood, where the River Wharfe is forced through a narrow chasm and can be particularly spectacular after rain. More riverside walking leads to Appletreewick, the first in a string of delightful limestone villages, and on to Burnsall which is idyllically situated on a large meander in the river.

Classic Dales: Kettlewell to Beckermonds

From Burnsall the route carries on along the Wharfedale valley and enters the small market town of Grassington, the last town before Sedbergh, on the eastern fringes of the National Park. After Grassington the route leaves the valley for a few miles and climbs up to a plateau of limestone pavement. Here, millions of years of rainwater have dissolved deep crevices in the limestone, splitting the surface spectacularly.

The Wharfe is rejoined at Kettlewell, one of the honey pot villages of the Dales and the path follows the river gently upstream past the villages of Starbotton, Buckden









1: 017687 72335

e: info@mickledore.co.uk

w: www.mickledore.co.uk



and Hubberholme. This is where Wharfedale officially finishes and the route continues along the beck side up the Bowness on Windermere narrow vale to Beckermonds.

#### Cam Fell and Dentdale

The character of the route changes markedly here as the path climbs out of the cosy confines of Wharfedale over the wild moorland of Cam Fell. An altitude of 450m is reached at Cam Houses giving dramatic views of the Yorkshire Three Peaks, before the route descends towards Ribblehead and its famous viaduct. Moor fell sides soon lead to the gentler countryside of the River Dee and Dentdale. Riverside paths meander downstream to the village of Dent, with its narrow cobbled streets and on to Sedbergh, a small market town nestling under the steep Howgill fells.

#### **Sedbergh to Bowness on Windermere**

After Sedbergh, the walk skirts under the Howgills and along the River Lune for a few miles, where the character of the route changes again. The riversides of the Dales are left behind, as the route passes through the rolling countryside separating the National Parks of the Yorkshire Dales and the Lake District. Views of distant Lakeland mountains become more impressive as Windermere is approached.



#### **Additional Days**

The linked towns of Windermere and Bowness at the heart of the Lake District have been an attraction for visitors since Victorian times. With the lake shore of Windermere so close, there is always something to do whatever the season walking along the lakeside, enjoying panoramic views of the lake and mountains from several viewpoints, experiencing a whole host of water-based activities, luxuriating in the pleasures of travelling around the area by steamer, open-top bus or steam locomotive or discovering the lake for yourself by hiring a rowing boat, dinghy or cruiser. Away from the lake shore is a varied choice of heritage sites, historic houses, colourful gardens and other visitor attractions.

### Getting There and Away

Detailed instructions on getting to your first night's accommodation by car, or on foot from the nearest train or bus station, will also be included in the holiday pack on individual accommodation maps.

### **Getting There:**

By Air: The nearest airports are Manchester International (MAN) and Leeds Bradford (LBA). There are frequent buses or trains from the airports to Ilkley (Manchester to Ilkley is 53 miles, and Leeds to Ilkley is 17 miles).

By Public Transport: The nearest main railway station is Leeds, where there are rail connections to Ilkley.

By Road: Ilkley is situated in the Yorkshire Dales. The nearest city is Leeds (17 miles).

### **Returning from Bowness on** Windermere:

By Air: There is a railway station in Windermere, where you can catch trains to airports: Manchester (approx 2 hours) and Leeds (approx 3 hours).

By Public Transport: There is a train station in Windermere for travel to Oxenholme on the west coast mainline. You can also travel by bus on the National Express coach service.

By Road: A591 to M6 motorway.









1: 017687 72335

e: info@mickledore.co.uk

w: www.mickledore.co.uk





We specialise in self guided walks because How to Book we think it's the best way to really experience local landscapes, cultures & history. You walk under your own steam, at your own pace, safe in the knowledge that we have organised everything, and help is only a phone call away. We book all you accommodation, move your luggage between overnight stops, provide you with maps and guidebooks, and all the details you need for a successful holiday. You just turn up and walk!

#### Inbuilt flexibility

Our holidays are designed to be flexible and can therefore be tailored to suit your requirements. If you're looking for something different, or extra, from the holidays described here, give us a ring and we'll do our best to please!

You can start on any day you like. We can arrange extra nights at any of the overnight stops, allowing for rest days or giving you more time to explore the locality. Or you can book part of a walk if you don't have the time to complete the entire distance.

Once you have decided which holiday you wish to book, please fill in the form at the back of this brochure and either post or email it to us. We will get in touch with you shortly afterwards to confirm your holiday details.

Alternatively you can book on our website mickledore.co.uk, or telephone us in office hours.

# Accommodation

Good accommodation and friendly hosts are an essential part of any holiday. We make a special effort to find the hidden gems, as well as keeping a close eye on the quality of the more mainstream accommodation.

As well as visiting the accommodation ourselves, we ask all our customers to complete a short evaluation on each night's accommodation, which then gives us an insight in to the day-to-day operation, and lets us spot any potential issues before they become a problem.

The Dales Way includes a great variety of accommodation, including small country hotels, guest houses, bed and breakfasts, farm house accommodation, and



Victorian town houses. In selecting the accommodation we look for helpful, friendly hosts with good quality, characterful accommodation close to the trail. Occasionally we may use a chain hotel.

#### Single Rooms

We are happy to book single rooms on this walk at a supplement, but can't normally book more than 2 single rooms for any 1 group.

## What We Provide

#### **All Holidays**

Accommodation Overnight Bed and Breakfast accommodation in selected hotels, farmhouses, village inns, guest houses and family B&Bs including a Full English or Continental breakfast.

Guidebook A guidebook with route information, maps, photos and background information.

### Information of Services Along the Route

A comprehensive Service Info sheet, including services such as cash points, banks, post offices, village shops, inns, cafes and taxis.

Maps A waterproof 1:40000 map from Harvey Maps covering the whole route.







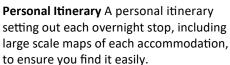


1: 017687 72335

e: info@mickledore.co.uk

w: www.mickledore.co.uk





**Emergency Telephone Support** If you get in to difficulties during your holiday, we are always available to help, even out of office hours.

**12.5% discount at Cotswold Outdoors** We will issue you with a 12.5% Discount Card valid at all Cotswold Outdoor stores, and online, for the whole year on confirmation of your booking.

#### **Options**

Luggage Transport We will transfer your luggage between each overnight stop — leave your luggage at the accommodation when you set off in the morning, it will be moved on to your next B&B. You only need to carry a small day sack with the clothes and provisions you require during the day's walk. We ask you to limit your luggage to one bag per person, up to 18kg.

Packed Lunches Provided for each day's walking and recommended on this holiday as there will not always be a handy shop or cafe on the route.

**Off Road Parking** If you are travelling by car we can usually arrange off road



(There may be a small charge for this). Arrangement of return transport We can also arrange your transfer back to your car, (or advise you when public transport is a better option).

parking for the duration of your trip.

## What's not Included

Evening Meals Your evening meal isn't included in the package, but we include full details and recommendations for each evening meal in your itinerary. You will normally be within walking distance of a pub and/or restaurant, or where there is good food available at the accommodation, we'll book that for you. Allow about £30.00 per night.

Transport to the Start & Away from the Finish

Taxi or Bus transport if you need to miss a stage (but we'll help you organise it if you need help)

**Travel Insurance** Even if you are based in the UK travel insurance is worth having.

#### **Prices**

Detailed prices for all our holidays are available on the website mickledore.co.uk

### About Mickledore

Mickledore Travel is based in Keswick at the heart of the English Lake District. We are one of the leading specialists in self guided walking and cycling holidays in the UK, and provide a friendly, professional and flexible service.

We are walkers and cyclists ourselves, so it really matters to us that you have a good holiday. We are still a small business, with a lot of local knowledge, and personal enthusiasm for the outdoors. If you've got any queries, we're always happy to help, so don't hesitate to pick up the phone or drop us an email, or call in and see us if you're in Keswick.

We specialise in UK holidays, and by concentrating on what we consider the best routes, we get to know the trails, accommodation, and local area intimately.

- All your accommodation has been carefully selected and is regularly monitored.
- We listen to you and tailor each holiday to meet your requirements.
- We have an excellent level of customer service.
- We have 15 years experience, and very high levels of customer satisfaction.









017687 72335

e: info@mickledore.co.uk

w: www.mickledore.co.uk





- Peace of mind help is only ever a telephone call away
- We are all outdoor enthusiasts we know what makes a good holiday, and we want you to have one!
- 15% discount card for all your outdoor equipment purchases from Cotswold Outdoors.
- 100% financial protection in the very unlikely event of Mickledore's financial failure, you receive a full refund.

standards in all aspects of tour operating.

Mickledore Travel abides by AITO's Code of Conduct and adheres to the Quality Charter which can be viewed at aito.com.



plenty of customer reviews on our Website but here are a couple of comments to give you a flavour:

Your telephone and email responses were excellent. We booked at short notice and were very impressed with the service.

Everything went according to plan.

Barbara McDowall, Leatherhead

My husband and I agree that it was one of the best adventures we've ever had. The accommodations you booked for us were wonderful, the people fun, the food delicious. Thank you so much for putting together a wonderful vacation for us. Becky Murphy, California, USA

### **Book With Confidence**

#### **Financial Protection**

Your payments are fully protected against our financial failure. We are members of the Association of Independent Tour Operators (AITO), and have arranged bonding through ABTA. This means that in the unlikely event of our financial failure, any monies you have paid to us will be refunded. This bonding is fully compliant with the Package Travel Regulations and provides 100% financial protection.

#### **AITO Quality Statement**

Mickledore Travel is a member of the Association of Independent Tour Operators. The Association represents Britain's leading independent tour operators. It promotes high levels of professionalism and a shared concern for quality and personal service. The Association encourages the highest

Visit the website to find out more about the Association or call 020 8744 9280.

### Client Feedback

We're proud of our reputation for quality holidays on the Dales Way. There are











t: 017687 72335

e: info@mickledore.co.uk

w: www.mickledore.co.uk

# Dales Way

Ilkley to Bowness in 6 Days Walking Ilkley to Bowness in 7 Days Ilkley to Bowness in 8 Days								S	
Code: DW7			Walking Code: DW8		Walking Code: DW9				
		M	km		M	km		M	km
Day 1	Travel to Ilkley for your first night of accommodation			Travel to Ilkley for your first night of accommodation		Travel to Ilkley for your first night of accommodation			
Day 2	Ilkley to Burnsall	13	21	Ilkley to Grassington	17	27	Ilkley to Bolton Abbey then transfer to Burnsall	6	10
Day 3	Burnsall to Hubberholme	16	26	Grassington to Hubberholme	12	19	Transfer back to Bolton Abbey then walk to Grassington	11	18
Day 4	Hubberholme to Dentdale	16	26	Hubberholme to Ribblehead	12	19	Grassington to Hubberholme	12	19
Day 5	Dentdale to Howgill	15	24	Ribblehead to Dent	10	16	Hubberholme to Ribblehead	12	19
Day 6	Howgill to Burneside then transfer to Kendall	11	18	Dent to Howgill	10	16	Ribblehead to Dent	10	16
Day 7	Transfer back to Burneside then walk to Bowness on Windermere	10	16	Howgill to Burneside then transfer to Kendal	11	18	Dent to Howgill	10	16
Day 8	Depart from Bowness on Windermere after breakfast.			Transfer back to Burneside then walk to Bowness on Windermere	10	16	Howgill to Burneside then transfer to Kendal	11	18
Day 9				Depart from Bowness on Windermere after breakfast.		Transfer back to Burneside then walk to Bowness on Windermere	10	16	
Day 10						Depart from Bowness on Windermere after breakfast.			









t: 017687 72335

**Contact Details** 

e: info@mickledore.co.uk

w: www.mickledore.co.uk

# **Booking Form**

Mobile Telephone			Landline telephone					
		••••••	Emergency come					
Your Hol	iuay							
			liday Name					
Date of Fir	st Night	•••••	Date of Last Night					
Party Me	embers							
Title	First Name		Last Name	Date of Birth				
Options			Rooms Required		Rest Days (give date & location)			
Luggage Tra	nsport	Y/N	No. Double Rooms					
Packed Lunches		Y/N	No. Twin Rooms					
Off Street Parking Y		Y/N	No. Single Occupancy Rooms					
Return Transfer required (additional charge) Y/N								
Comments (	special diets, other requirements	s etc): .						
Upon recei	pt of your booking form Mickl	edore	will send by email a confirmation	with the full	price and 20% deposit			
cost requir	ed. You can pay by card or ch	eque (	GBP only for cheque).					
How did yo	ou hear about Mickledore Trav	/el?						





